3000 Easy Steps

Large Scale Data Integration and Stewardship

Texas GIS Forum

October 2024

What are parcels



Parcels are legal instruments referencing real features to make land ownership transferable



Behold, A Parcel

BEGINNING at an iron rod set in the North line of the SW/4 of the NE/4 of Section 32 for the NE corner of this tract, from which the NE corner of the SW/4 of the NE/4 of Section 32, Block 26, T&P Rwy Co. Surveys, Mitchell County, Texas, bears N. 77 degrees 00¹05"E 471.04 ft.;

THENCE S. 13 degrees 02'55" E 580.68 ft. to a point in concrete around a 4" iron pipe post for the SE corner of this tract, from which the center of said 4" pipe post bears S 75 degrees 25'46" W 0.66 ft.;

THENCE S 76 degrees 49'00" W 640.44 ft. to a 1-1/4" Brass Cap in concrete for the SW corner of this tract;

THENCE N. 13 degrees 00'00" W 582.74 ft. to a 1-1/4" Brass Cap in concrete and being in the North line of the SW/4 of the NE/4 of Section 32 for the NW corner of this tract;

THENCE N. 77 degrees 00'05" E with the North line of the SW/4 of the NE/4 of Section 32, 639.9 ft. to the place of beginning, containing 8.549 acres of land, more or less.

Precise, legally enforceable, but inconvenient for visualization and analysis



BEGINNING at an iron rod set in the North line of the SW/4 of the NE/4 of Section 32 for the NE corner of this tract, from which the NE corner of the SW/4 of the NE/4 of Section 32, Block 26, T&P Rwy Co. Surveys, Mitchell County, Texas, bears N. 77 degrees 00¹05"E 471.04 ft.;

THENCE S. 13 degrees 02'55" E 580.68 ft. to a point in concrete around a 4" iron pipe post for the SE corner of this tract, from which the center of said 4" pipe post bears S 75 degrees 25'46" W 0.66 ft.;

THENCE S 76 degrees 49'00" W 640.44 ft. to a 1-1/4" Brass Cap in concrete for the SW corner of this tract;

THENCE N. 13 degrees 00'00" W 582.74 ft. to a 1-1/4" Brass Cap in concrete and being in the North line of the SW/4 of the NE/4 of Section 32 for the NW corner of this tract;

THENCE N. 77 degrees 00'05" E with the North line of the SW/4 of the NE/4 of Section 32, 639.9 ft. to the place of beginning, containing 8.549 acres of land, more or less.

THENCE... I am lost





A picture is worth a thousand THENCEs

The Challenges of Herding 3,244 Cats Counties

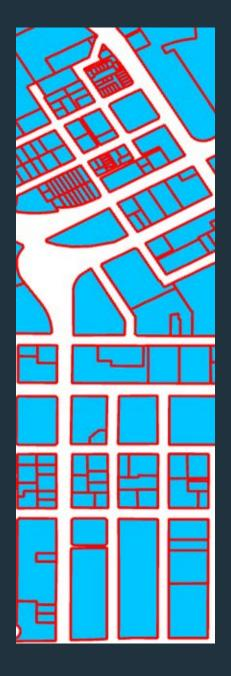
PIN	SITUS	MAILING	OWNER	PRV_PIN
APN	SUB	вьоск	LOT	FULL_ADDR
NAME	ASSR_NUM	DIR	NUM	STREET
PARCELNO	OWNNAME	HOUSENUM	STREET	UNIT
воок	PAGE	LOT	OWN1_LN	OWN1_FN


PIN	SITUS	MAILING	OWNER	PRV_PIN
APN	SUB	BLOCK	LOT	ADDRESS
NAME	ASSR_NUM	DIR	NUM	STREET
PARCELNO	OWNNAME	HOUSENUM	STREET	UNIT
воок	PAGE	LOT	OWN1_LN	OWN1_FN


PIN	SITUS	MAILING	OWNER	PRV_PIN
APN	SUB	вьоск	LOT	FULL_ADDR
NAME	ASSR_NUM	DIR	NUM	STREET
PARCELNO	OWNNAME	HOUSENUM	STREET	UNIT
воок	PAGE	LOT	OWN1_LN	OWN1_FN

PIN	SITUS	MAILING	OWNER	PRV_PIN
APN	SUB	вьоск	LOT	FULL_ADDR
NAME	ASSR_NUM	DIR	NUM	STREET
PARCELNO	OWNNAME	HOUSENUM	STREET	UNIT
воок	PAGE	LOT	OWN1_LN	OWN1_FN

PIN	SITUS	MAILING	OWNER	PRV_PIN
APN	SUB	BLOCK	LOT	FULL_ADDR
NAME	ASSR_NUM	DIR	NUM	STREET
PARCELNO	OWNNAME	HOUSENUM	STREET	UNIT
воок	PAGE	LOT	OWN1_LN	OWN1_FN








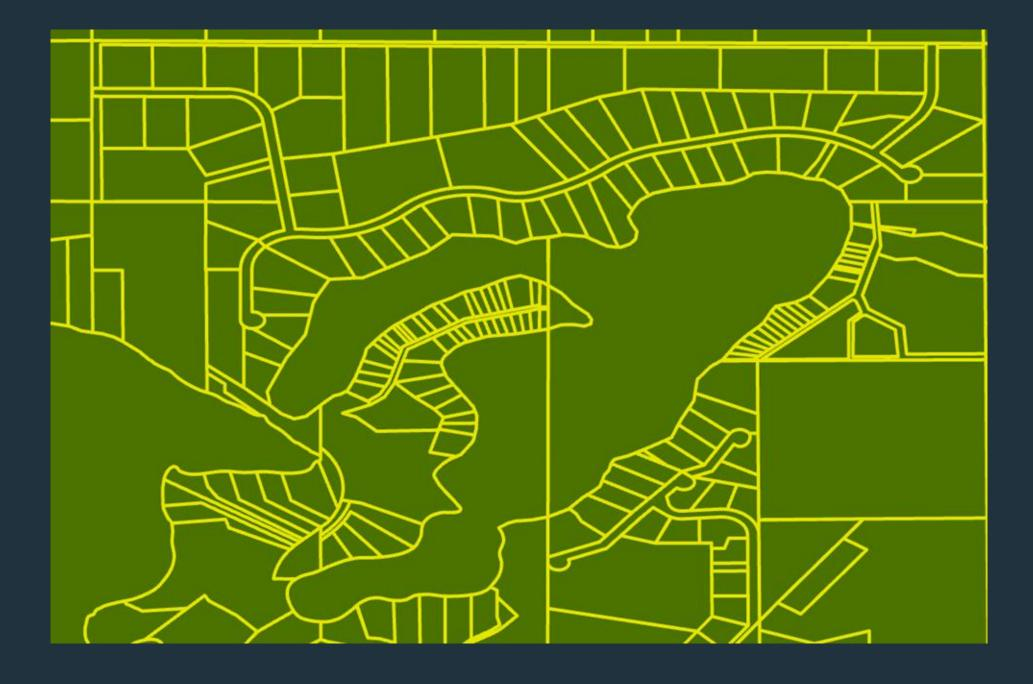


by legal lot





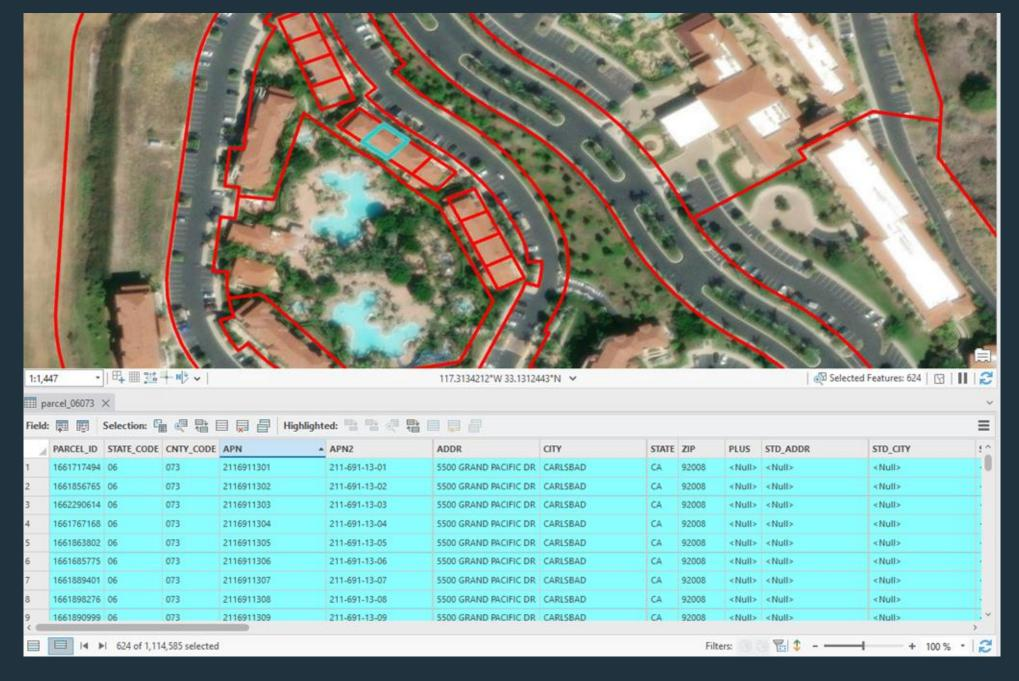
by owner parcel





M Moral Shout

Mamagement







a bit TOO smug...







This is How We Do It



PIN	SITUS	MAILING	OWNER	PRV_PIN		
	31100	MAILING	OWNER	1 100_1 110		
APN	SUB	ВLОСК	LOT	FULL_ADDR		
NAME	ASSR_NUM	DIR	NUM	STREET		
PARCELNO	OWNNAME	HOUSENUM	STREET	UNIT		
воок	PAGE	LOT	OWN1_LN	OWN1_FN		
APN						

PIN	SITUS	MAILING	OWNER	PRV_PIN
APN	SUB	вьоск	LOT	FULL_ADDR
NAME	ASSR_NUM	DIR /	NUM	STREET
PARCELNO	OWNNAME	HOUSENUM	STREET	UNIT
воок	PAGE	LOT	OWN1_LN	OWN1_FN
APN	APN2			

PIN	SITUS	MAILING	OWNER	PRV_PIN
APN	SUB	BLOCK	LOT	FULL_ADDR
NAME	ASSR_NUM	DIR	NUM	STREET
PARCELNO	OWNNAME	HOUSENUM	STREET	UNIT
воок	PAGE	LOT	ØWN1_LN	OWN1_FN
APN	APN2	SITUS		

12629 + Redbud Trail

8109 + W + Heatherglen + St

16238 + Tanglewood + Way + Apt 26C

526 W + 300 S

12629 Redbud Trail Buda TX 78610

8109 W Heatherglen St Springfield

RES 16238 Tanglewood Way Apt 26C

000526 W 00300 S





In County GIS We Trust

State Plane Coordinate System

Rick King compiled and organized the information on this page, long hosted at the now defunct home.comcast.net/-rickking04/gis/spc.htm. A quick Google search shows almost 400 links to that page from across the geospatial community, from universities to professionals to students. Upon finding that it had vanished, I contacted Rick, and he has graciously allowed me to maintain it for those in need of this very useful information.

In 2018, GeoHipster did an interview with Rick and me. Please direct all inquiries here.



DOWNLOADS

Github | Excel | Map | Metadata

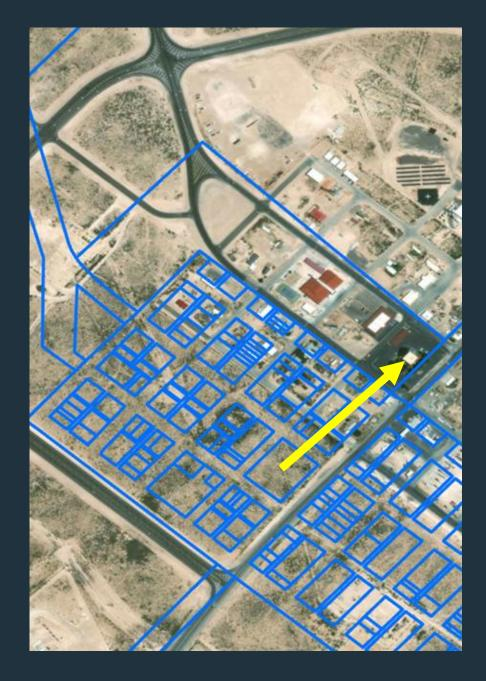
stateplane.org

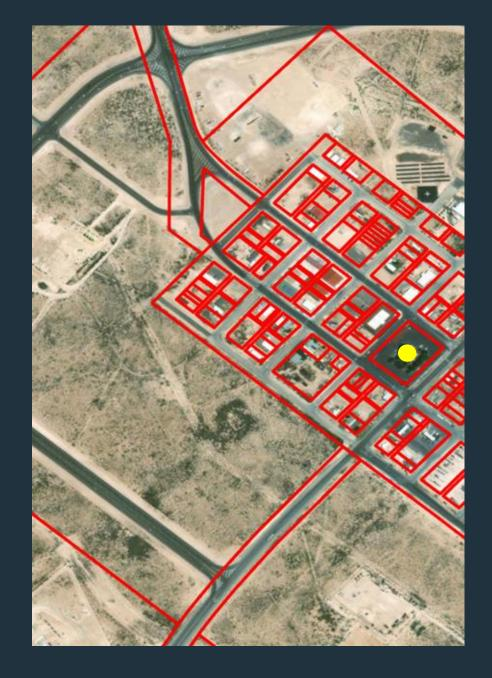


$A \xrightarrow{A'} B \xrightarrow{B'} B'$ $A \xrightarrow{e_{x}} e_{y}$ $RMSE_{x} = \sqrt{\frac{\sum e_{x_{i}}^{2}}{n}}$ $RMSE_{y} = \sqrt{\frac{\sum e_{y_{i}}^{2}}{n}}$

3 m

(math not to scale)





Mora Mount

Monetanea



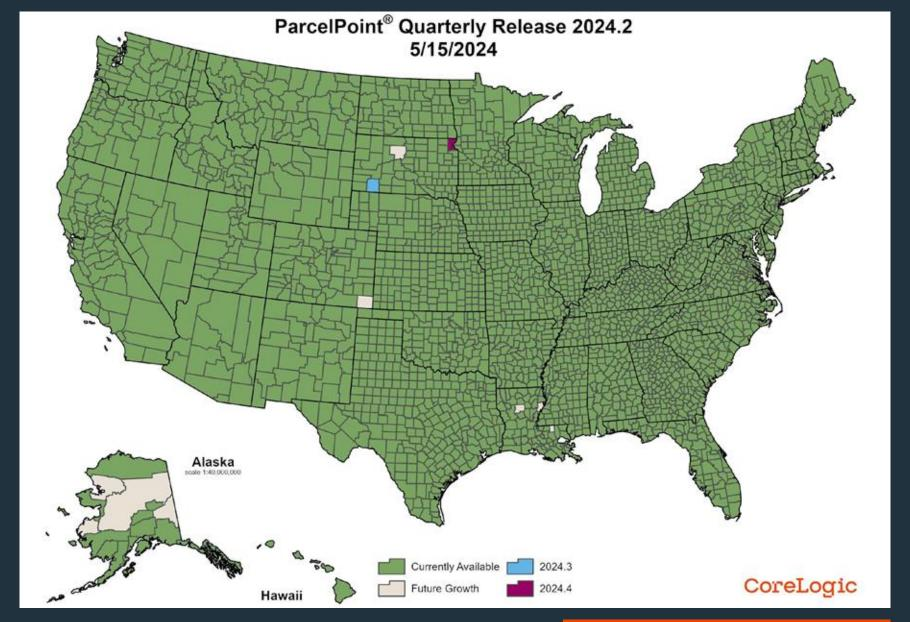




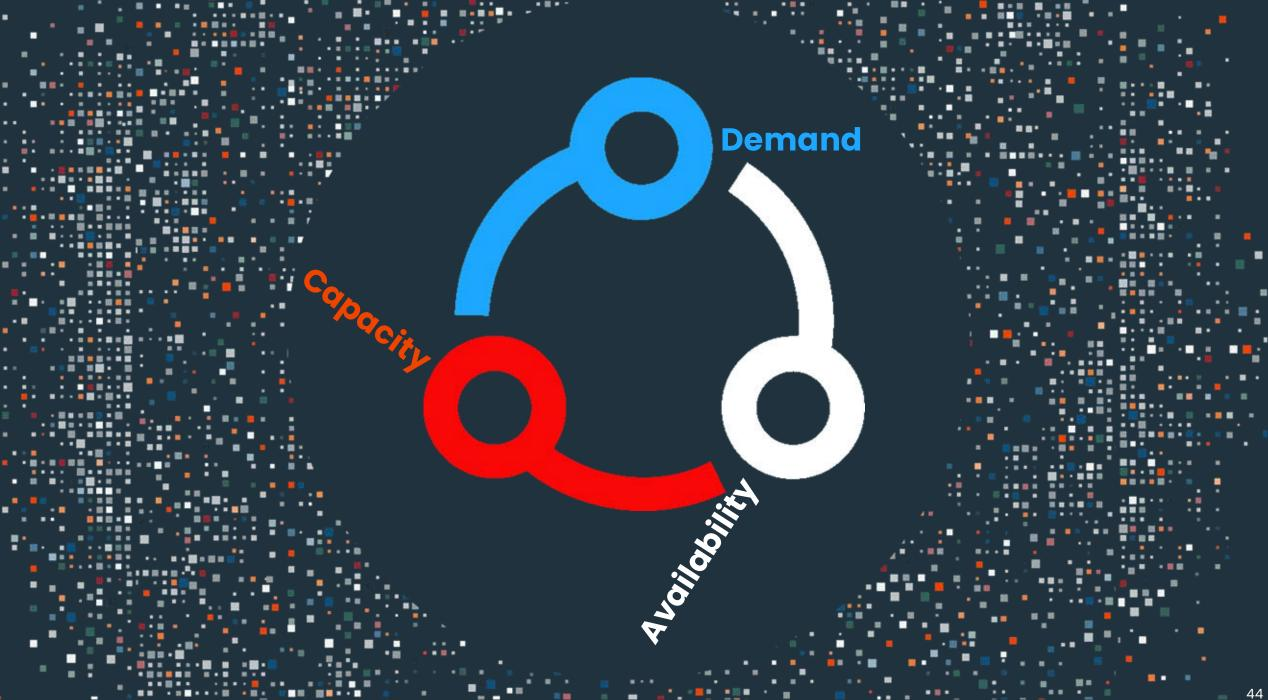
The Parcels Must Flow

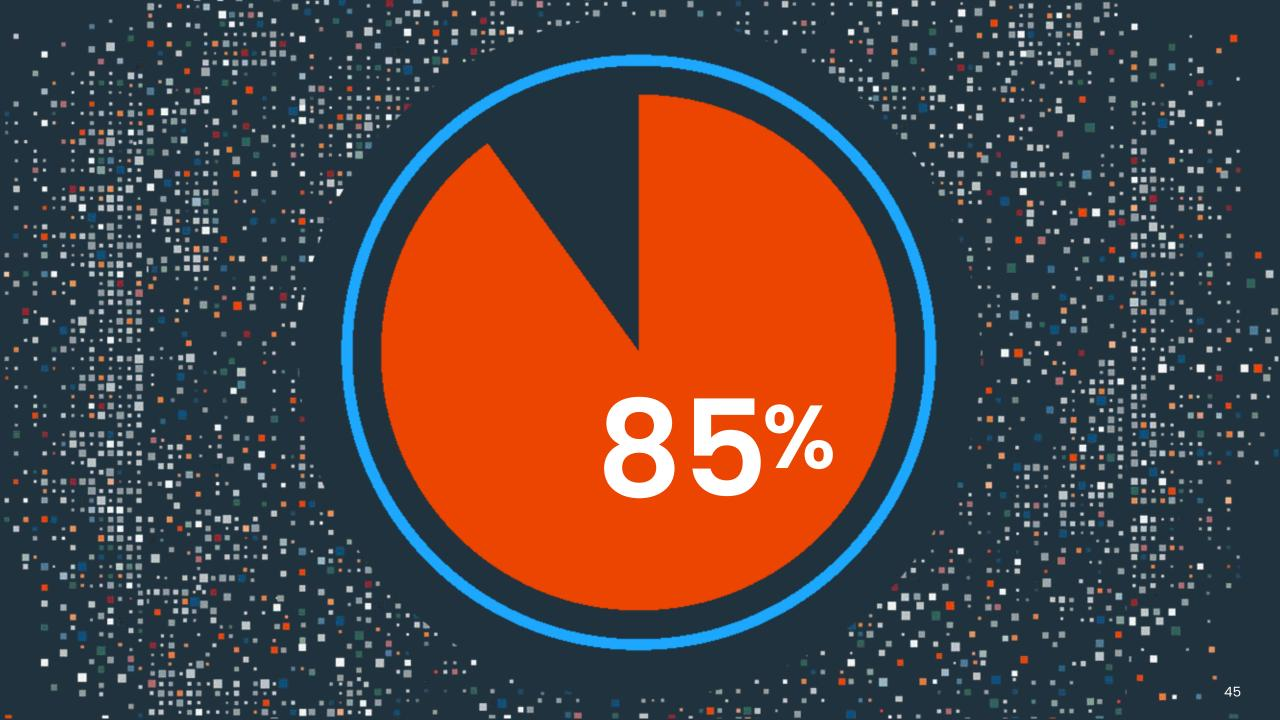






parcel data is brat [?]













REVISION ID

REVISION ID

REVISION ID

REVISION ID





SHP

DBF

SHX

PRJ



LICENSING

ATTRIBUTION

COVERAGE

FEATURE COUNT

ATTRIBUTES

Mora Mount

Metadata.













FEATURES

32,269

NSSDA

10 m

FEATURES

33,654

NSSDA

10 m

FEATURES

33,441

NSSDA

8 m

FEATURES

35,113

NSSDA

8 m

The Long Game

How It Started

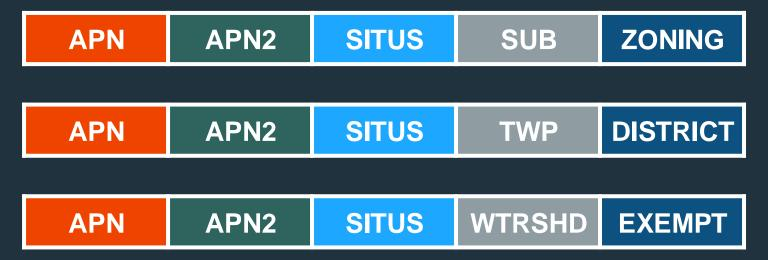
APN APN2 SITUS OWNER MAILING

APN APN2 SITUS OWNER MAILING

APN APN2 SITUS OWNER MAILING

How It's Going



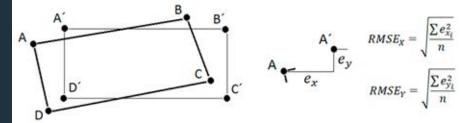


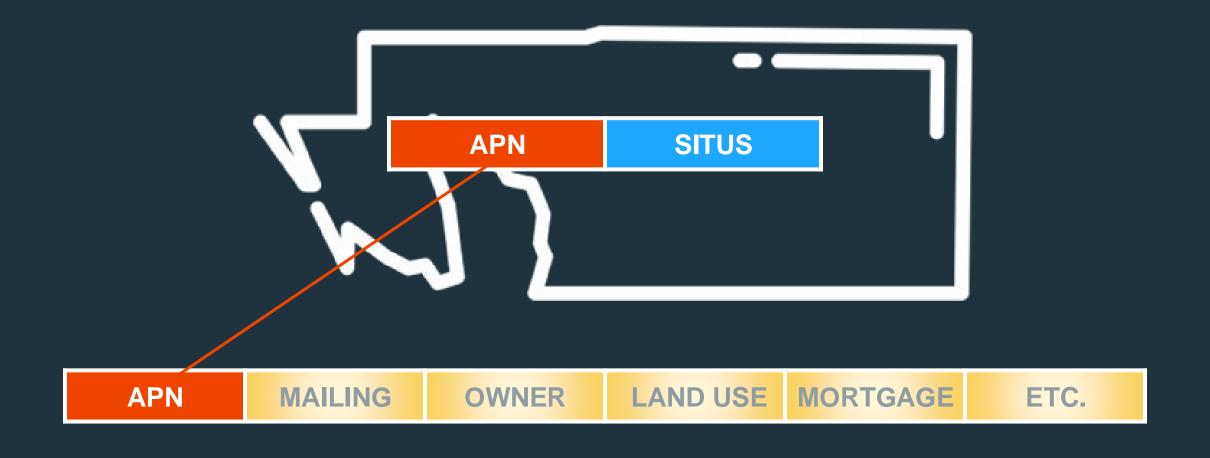
APN	APN2	SITUS	OWNER	LAST_SALE
45897-B-02	M4986	326 PECAN ST	WAKEM	126300
APN	APN2	SITUS	OWNER	LAST_SALE
45897-B-02	M4986	326 PECAN ST	RIVERA	216500
APN	APN2	SITUS	OWNER	LAST_SALE
45897-B-02	M4986	326 PECAN ST	AU	365000
APN	APN2	SITUS	OWNER	LAST_SALE
45897-B-02	M4986	326 PECAN ST	CLAYTON	292000







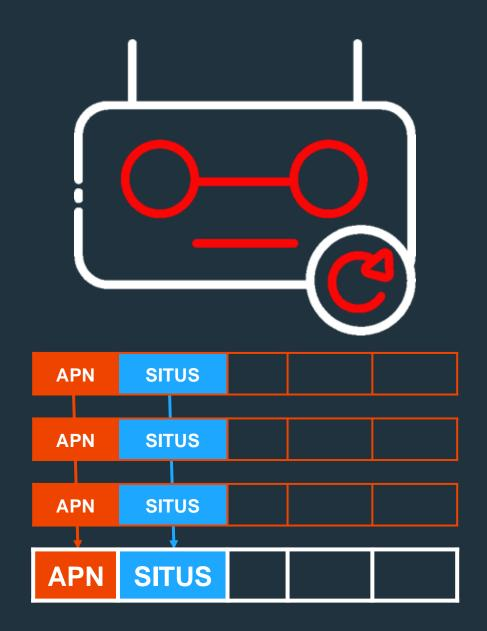




etc. is short for "200+ attributes"



better, faster, stronger





our work is never over

3000 Easy Steps

Large Scale Data Integration and Stewardship

Texas GIS Forum

October 2024

Data Acquisition

Brenda Koch | Richard Ricks | Cindy Hart | Angie Chua | Celeste Little | Mara Gomez | Ping Galimba

GIS

Andy Strawn | Ryan Murphey | Gilbert Ramon | Patrick Mason | Mason Gedanken | Timmy Szpakowski

Francisco Padilla | Janis Holliman | Tatjana Zivkovic | Richard Gainey | Darrin Speer

Managers

Mark Dorsey | Kate Wilhelm | Nydia Pacheco

Russell Taylor rutaylor@corelogic.com ret3.net stateplane.org



Illustration Sources

```
no gifts by verry poernomo from Noun Project (CC BY 3.0)
Native American Loss of Land from UKMR
confusion by Toli from Noun Project (CC BY 3.0)
human brain by Atif Arshad from Noun Project (CC BY 3.0)
Venn Diagram by Nurfajri Aldi from Noun Project (CC BY 3.0)
authority by kensocon from Noun Project (CC BY 3.0)
stateplane.org by Russell Taylor from stateplane.org
resource mapping by Wagiman from Noun Project (CC BY 3.0)
scales by Aidan Stonehouse from Noun Project (CC BY 3.0)
Mortgage by supalerk laipawat from Noun Project (CC BY 3.0)
NSSDA Graphic by Ruiz-Lendínez, Juan José, Francisco Javier Ariza-López, and Manuel Antonio Ureña-Cámara. 2019. "Study of NSSDA Variability by Means of
Automatic Positional Accuracy Assessment Methods" ISPRS International Journal of Geo-Information 8, no. 12: 552. https://doi.org/10.3390/ijai8120552
Share by Gregor Cresnar from Noun Project (CC BY 3.0)
progress 90% by Roberto Chiaveri from Noun Project (CC BY 3.0)
website by Larea from Noun Project (CC BY 3.0)
Download by Melisa Lutfiani from Noun Project (CC BY 3.0)
Map by Sunrise from Noun Project (CC BY 3.0)
Time by Arto Moro from Noun Project (CC BY 3.0)
nassau county by Ary Prasetyo from Noun Project (CC BY 3.0)
lancaster county by Ary Prasetyo from Noun Project (CC BY 3.0)
brunswick county by Ary Prasetyo from Noun Project (CC BY 3.0)
charlotte county by Ary Prasetyo from Noun Project (CC BY 3.0)
Move by Tomas Knopp from Noun Project (CC BY 3.0)
Zoom by Serena from Noun Project (CC BY 3.0)
script by Critical_icon from Noun Project (CC BY 3.0)
Robot by BEARicons from Noun Project (CC BY 3.0)
specialist team by Delwar Hossain from Noun Project (CC BY 3.0)
all other images are by CoreLogic, all rights reserved
```